

Égalité Fraternité



HIGHLY PATHOGENIC AVIAN INFLUENZA SITUATION IN FRANCE

SCoPAFF March, 14 2022



HPAI situation

Last update 10/03/2022

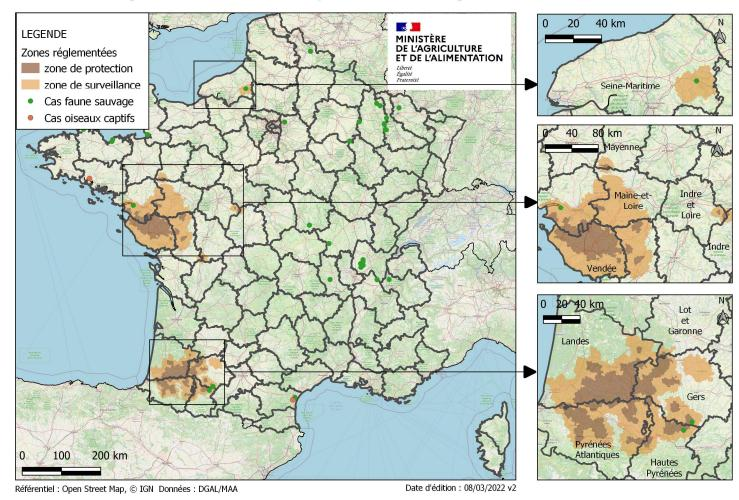
Poultry: 626 confirmed outbreaks

✓ South-West region: 361

✓ West : 238

Wildlife: 36 cases

Zones réglementées liées aux foyers et cas sauvages IAHP détectés en France





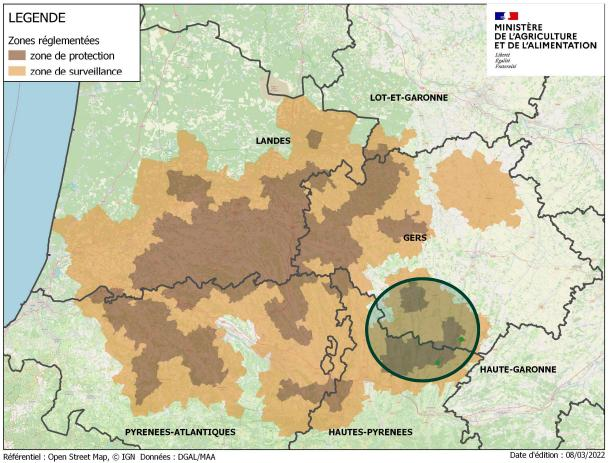
South-West region

Update 03/10/2022

361 confirmed outbreaks

- Stabilization in the central coalescent area (none outbreak)
- Evolving situation in the area at the Hautes-Pyrénées/Gers border

Zones réglementées liées aux foyers IAHP dans le Sud-Ouest





West region

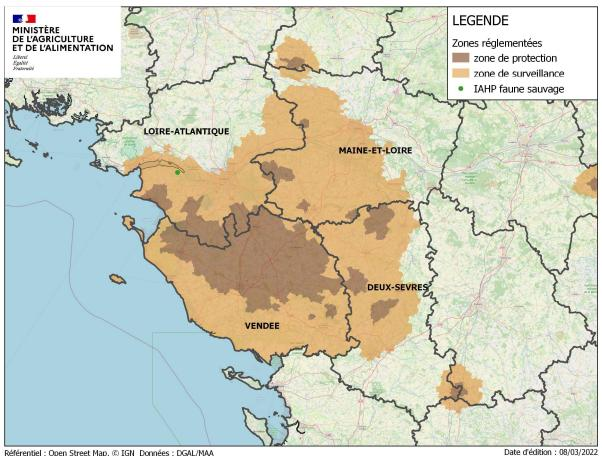
Update 10/03/2022

238 confirmed outbreaks

All sectors affected: 60% ducks and 10% turkeys

Very evolving situation since 26/02/2022

Zones réglementées et foyers IAHP dans l'Ouest



Référentiel: Open Street Map, © IGN Données: DGAL/MAA

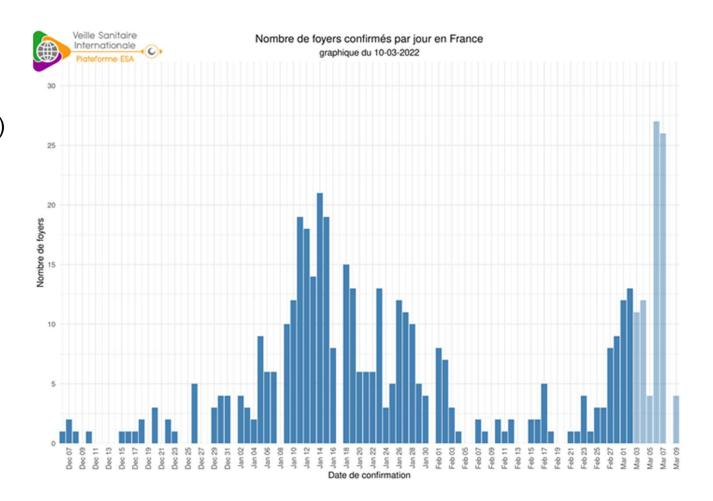


Evolution of the number of outbreaks

Two epidemiological waves

(Period from 12/01/2021 to 10/03/2022)

- ✓ The first wave in South West area
- ✓ The second wave in West region







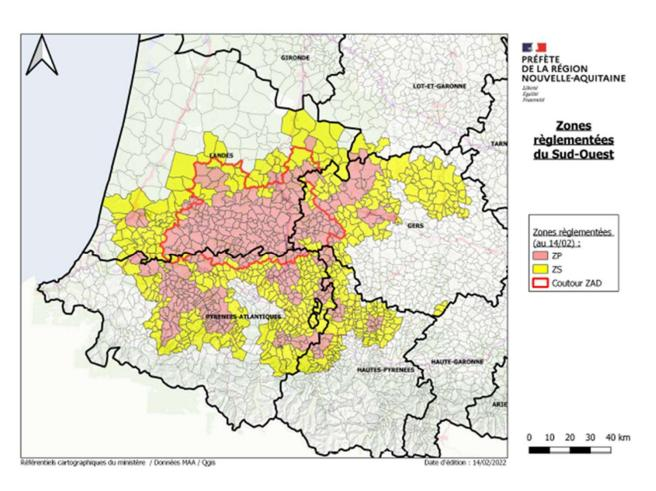
Liberté Égalité Fraternité

Control strategy in South-West region



Control strategy in South-West

- Further restricted zone (ZRS)
- In the central coalescent area,
 "Regional fallow" i.e.
 depopulation of all poultry farms in order to quickly reduce animal density and stop the spread
 - ► Zone à dépeupler (ZAD) in red
- Peripheral areas to the ZAD :
 Perifocal preventive depopulation





Restocking in South-West

- Same strategy applied to palmipeds and gallinaceous birds
- Zonal approach: coherent geographical perimeter(s) constituting the same epidemiological entity.
 - ✓ Zone to depopulate (ZAD)
 - ✓ Peripheral areas to the ZAD
 - ✓ Isolated areas
- Criteria to consider stabilization of the zone : no new HPAI outbreak should be confirmed within 21 days.
- Consideration of Areas at high risk of spread (ZRD)
- Implementation of a "vide sanitaire": 4 weeks in addition to the minimum duration after the last outbreak





Liberté Égalité Fraternité

Control strategy in West region

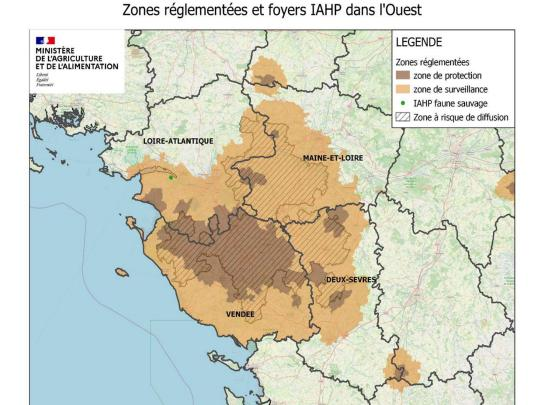
Vendée, Loire Atlantique, Deux Sèvres et Maine et Loire



Restricted zone

Référentiel : Open Street Map, © IGN Données : DGAL/MAA

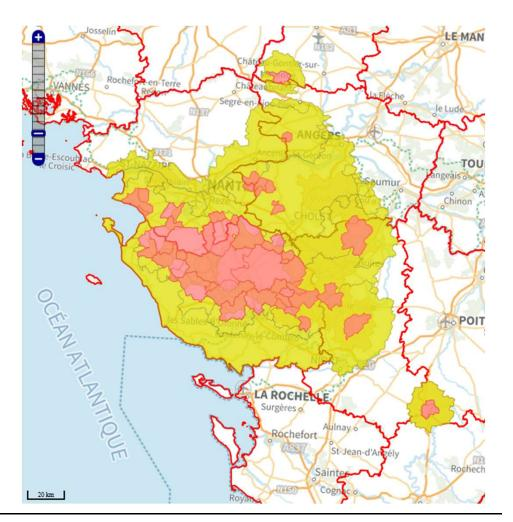
- Extension of the surveillance zone to a minimum of 20 km around the outbreaks and taking into account the ZRD - area at high risk of spread (Prefectural Decrees from March, 7-8th 2022)
- Outbreak depopulation:
 Large volumes of animals: 10-20,000
 poultry per building / several buildings per farm
- Preventive depopulation





Stand-still: ban of movements

- Exemption for slaughter in the restricted area
- Exemptions for hatching eggs and day-old chicks to free zone:
 - Strengthened biosafety protocol (Technical Instruction n°2022-192)
 - Before leaving the restricted area, mandatory passage trough a washing station





Thank you for your attention

